# Initial Environmental and Social Examination Report


#### **PUBLIC**

Document version: Final November 2024

Bangladesh: Muktagacha Solar Power Project

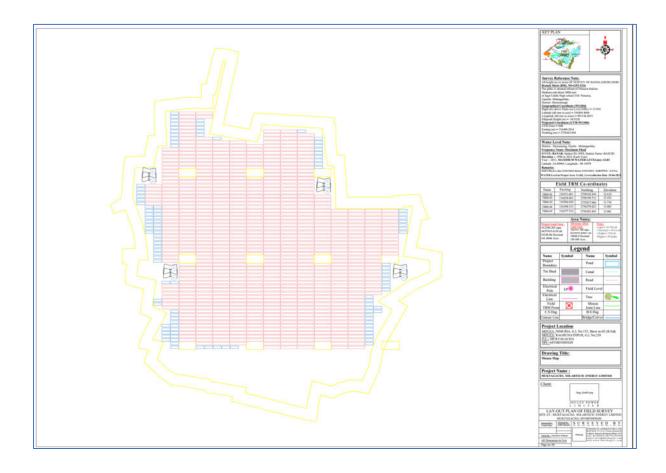
PART 4

This initial environmental and social examination report is a document of the borrower. The views expressed herein do not necessarily represent those of ADB's Board of Directors, Management, or Staff, and may be preliminary in nature. Your attention is directed to the <u>"terms of use"</u> section of ADB's website.
In preparing any country program or strategy, financing any project, or by making any designation of or reference to a particular territory or geographic area in this document, ADB does not intend to make any judgments as to the legal or other status of any territory or area.



## **APPENDIX A**

## **Appendix A: Project Layout Map**



#### **APPENDIX B**

#### Appendix B: No Objection Certificate (NOC) from

#### Appendix B-1: NOC from Department of Agriculture



গণপ্ৰজাতশ্ৰী বাংলাদেশ সরকার উপজেলা ভূমি অফিস মুক্তাগাছা, ময়মনসিংহ।



भावक न१-७5.80, ७5७0,०००,००,००5.२५-

তাবিখ: ০৬ ১০ ২০২১ খ্রি:

বিষয় : সমসনশিংহ জেলার মুক্তাগাছা উপজেলায় প্রতাবিত "20 MW (AC) Grid tied Solar Power Plant" স্থাপনের জন্য ৬নং মানকোন ইউনিয়নের নিমুরিয়া মৌজায় নির্ধারিত ৭৫.০৪ একর জমির পরিমাণ ও মালিকানা প্রত্যয়ন প্রসন্তো ।

সূত্র : ৩১। জেলা প্রশাসকের কার্যালয়ের সাধারণ শাখার স্মারক নং-৩৫.৪৫.৬১০০,১৩.৫৫.০১৬.১৮-৩৫২, তারিখ - ২২.০৯.২০২১ ০২। উপ-পরিচালক, আইপিপি সেল-০১, বিউবো, ঢাকার স্মারক নং-৫২, তারিখ – ১১.০৮.২০২১.

উপর্যুক্ত বিষয়ের প্রেক্ষিতে জানানো যাঙ্ছে যে, ভূমি/সাইট পরিদর্শন কমিটির ১৪.০৮.২০২১ রি. তারিখে সরেজমিনে পরিদর্শনে দেখা যায় যে, প্রস্তাবিত সৌর বিদ্যুদ প্রকল্পের জন্য নির্ধারিত জমিটি সম্নসনসিংহ জেলায় মুক্তাগাছা উপজেলার ৬নং মানকোন ইউনিয়নের নিমুরিয়া সৌজার সিট নং- ০২ এলাকায় অবস্থিত। জুলস পাওয়ার লিমিটেভ কর্তৃক প্রদত প্রস্তাবিত জমির রেকর্ড, মৌজা নকশা, সকল খতিয়ানের রেকর্ডপত্র জন্মায়ী প্রকল্প এলাকার জমির পরিমান ৭৫.০৪ একর।

#### পর্যালোচনা :

জুলস পাওয়ার লিমিটেড কর্তৃক বিদ্যুতায়নের জন্য প্রস্থাবিত "20 MW (AC) Grid tied Solar Power Plant" বারুবায়নের নিমিত্তে তফসিল বর্ণিত নির্ধারিত প্রকল্প এলাকার জমির বি.আর.এস খতিয়ান রেকর্ত অনুযায়ী শতভাগ ব্যক্তি মালিকানাধীন, যা সরকারি খাসজমি নয়। প্রধাবিত প্রকল্প এলাকার জমিটি বছরের বেশীর ভাগ সময় জলাবদ্ধ অবস্থায় থাকার কারণে কোন কৃষি কাজে ব্যবহার হয়না।

#### মতামত :

আমার জানামতে সৌর বিদ্যুৎ প্রকল্প পরিবেশ বাছব হওয়ায় সুক্তণাছা উপজেলায় এই প্রকল্পের গুরুত্ব অপরিসীমা স্থানীয় ভাবে বিদ্যুত্ব ক্রমবর্ধমান চাহিদা মেটাতে সহায়ক হবে, যা দেশের অর্থনৈতিক উন্নয়নে বিশেষ ভূমিকা রাখবে। এলাকার বেকার মুবকদের কর্মসংস্থানের ব্যবস্থা হবে এবং বর্তমান গণপ্রজাতগ্রী বাংলাদেশ সরকারের মাননীয় প্রধানমন্ত্রীর অন্যতম স্বল্প "ঘরে ঘরে বিদ্যুৎ" বাপ্তবায়নে সহায়ক হবে। সূতরাং বর্ণিত স্থানে প্রপ্রাবিত "20 MW (AC) Grid tied Solar Power Plant" স্থাপন করার জন্য পরবর্তী প্রয়োজনীয় ব্যবস্থা গ্রহণ করা যেতে পারে।

আপ্রায়ক ভূমি/সাইট পরিদর্শন কমিটি উপ-সচিব বিদ্যুৎ বিভাগ বিদ্যুৎ জালানী ও খনিজ সম্পদ মন্ত্রণালয়। ্রিমা: মাসুদ রানা স্থিপরিচিতি নং- ১৭৯৬০ সহকারী কমিশনার (ভূমি) মুক্তাগাছা, ময়মনসিংহ।

#### অনুলিপি : সদয় অবগতির জন্য :

০১। জেলা প্রশাসক, ময়মনসিংহ। ০২। অফিস কপি।

#### Appendix B-2: Site Clearence Certificate from Department of Environment



গণপ্রজাতন্ত্রী বাংলাদেশ সরকার পরিবেশ অধিদপ্তর ময়মনসিংহ জেলা কার্যালয় ৫৭, কাজী নজরুল ইসলাম রোড,ময়মনসিংহ। www.doe.gov.bd

অবস্থানগত ছাড়পত্ৰ

ছাড়পত্ৰ নং: ২৪-১১৭৬৪০

পরিবেশগত ব্যবস্থাপনা নিশ্চিতকরণ সাপেক্ষে সংযুক্ত শর্তে নিম্নবর্ণিত প্রতিষ্ঠান/প্রকল্পের অনুকূলে অবস্থানগত ছাড়পত্র প্রদান করা হলো:

প্রতিষ্ঠান/প্রকম্পের নাম : Muktagacha Solartech Energy Limited

উদ্যোক্তার নাম : Rayan Moyeen

সনাক্তকরণ নং : ১৫৩১৪৮

প্রতিষ্ঠান/প্রকম্পের কার্যক্রম : Solar Power প্রতিষ্ঠান/প্রকম্পের শ্রেণী : Yellow

প্রতিষ্ঠান/প্রকম্পের ঠিকানা District: Mymensing Thana/Upazila: Muktagacha

· Village: Nimuria & Raghunathpur

প্রদানের তারিখ : ০৬ মার্চ ২০২৪ মেয়াদ উত্তীর্ণের তারিখ : ০৫ মার্চ ২০২৬




এ ছাড়পত্র সনদের সাথে পৃথকভাবে সংযুক্ত প্রদত্ত শর্তাবলী যথাযথভাবে প্রতিপালন করতে হবে, অন্যথায় ছাড়পত্র বাতিল/ক্ষতিপূরণ আদায়সহ যে কোন আইনানুগ ব্যবস্থা গ্রহণ করা হবে।

বিংদ্রঃ এটি একটি সিস্টেম জেনারেটেড ছাড়পত্র এবং এতে কোনোরূপ স্বাক্ষরের প্রয়োজন নেই।

ছাড়প্রটি যাচাই করতে ভিজিট করুন: https://ecc.doe.gov.bd/certificate\_verification
Page 1 of 3

#### **Appendix B-3: Local Site Clearence Certificate**



## **APPENDIX C**

Appendix C: Photographs of KII FGD and Socioeconomic Survey

Appendix C-1: Photographs of KII and FGD





KII with UP Member

KII with Local Elite Person







KII with Female Landowner, Former Female member



KII with Sub-assistant Agricultural Officer



KII with Senior Upazila Fisheries Officer



KII with Assistant Engineer (Public Health)



KII with Headmaster of Nearest Educational Institution



KII with Branch Manager of Local NGO



FGD with Local People



FGD with Affected People



FGD with Local Farmers

# Final Report Initial Environmental and Social Examination of Muktagacha Solar Power Project at Muktagacha, Mymensingh





FGD with local businessmen group

FGD with Fish farmers

Appendix C-2: Photographs of Socioeconomic Survey









## Appendix C-3: Socioeconomic and Landowner Survey

	ocument code*													
-	rea Code *												$\perp$	
F	orm No.*													
proje opin this resp	rgy Limited. We are conducting a ect impact on people and their a ions and responses with respect t survey is confidential and will be i ionse to individuals or groups. We umerator's Name	ssets, an o a portion ntegrated	d to	esta the is th othe for you	blish sues. er info	the so We go rmation port in	ocio- uara on to	economete ntee that establis	nic b t the sh a l. Th	aseline. informa baseline	We a tion sl witho	re intere	ested th us	in yo
	unierator a Name	Couc		Orgin	ature			WODIIC	140			D/MM/\	/YYY	
	BASIC INFORMATION													
A. Re	spondent/HH's Mobile No.*					Т	Т	T	Τ					T
	18					_					_		_	
1	Name of the Respondent	. [												
2	Name of Head of Household	: [												
3	Number of Family Members		Tot	al.				Male	55		-	emale:		
0	Namber of Fahiny Weinberg	L	10.	.ui.				Ividio			- 1.	omaio.		
4	Village/Area Name	. [												
5	Upazlia	: [												
6	District Name													
Ť	Unsurface to the second second in the second	. [												
7	Religious Views	. [	1.	Musli	m	2.	Ch	nristian	3.	Buddhis	st 4.	Hindu	5.	Othe
8	Name of Ethnicity (if available)				1000		10000	9000=99 K-000	1000			2 34741755889892		5829303955
Ü	rame of Edifficity (if available)	. [												
9	Total Monthly Income of Household	the :												
10	Total Monthly Expenditure of Household	the :												
	8 (DA 19 (19 19 19 19 19 19 19 19 19 19 19 19 19 1	L												

#### **Final Report**

### Initial Environmental and Social Examination of Muktagacha Solar Power Project at Muktagacha, Mymensingh

	Full Name (Starting with Household Head)*	Relation with HOH	Sex	Age	Marital Status	Educational Qualification	Disability Type	Main Occupation	Secondary Occupation	Any exiting skill set/training	Total Monthly Income
_		-									
_		-									
		-									

#### **Final Report**

#### Initial Environmental and Social Examination of Muktagacha Solar Power Project at Muktagacha, Mymensingh

#### Household Survey Questionnaire for the Initial Environmental and Social Examination (IESE) of Muktagacha Solar Power Project \*\*Please use code only where applicable. Code is given below Main/Secondary Occupation Farming (Crop and Livestock) Relation with Household Head Self (Household Head) 1 Son-in-law 10 Agricultural Labor 2 Father 2 Daughter-in-law 11 Fisherman Mother 3 Daily Labor Grandson 12 Unpaid Family Work/Housewife Wife 4 13 Grand daughter Husband 5 Brother-in-law 14 Unemployed Seeking Employment 15 Daughter 6 Sister-in-law Commercial business, shops etc. Son 7 Niece 16 Driving Brother 8 17 Nephew Welding 10 Sister 9 Others (Specify) Tailor 11 Carpentry 12 Female Mechanics 13 Male 2 Technicians 14 3 Others Student 15 Marital Status None 16 Others Specify Skill Set Carpenter 1 Plumber 7 Widow/Widower 4 Electrician 2 Welding 8 Divorced 3 9 Mechanic Tailoring **Educational Qualification** Agro-based Training 4 Mason 10 Child (Not school going age) Primary 1 Cattle Rearing 5 None 11 Secondary 2 No education 7 Others (Specify) Driving 6 Higher Secondary School 3 Vocational Training 8 Bachelors 4 Others (Specify) Post-Graduation 5 No disability or incurable diseases 1 Disability 2 Others (specify)

TERNAL. This information is accessible to ADB Management and staff. It may be shared outside ADB with appropriate permission

1	Access to	Electricity			1. Ye	,		10	2. No			
	Access to	Electricity			1. 16:	3			2. 140			
2	Electricity	Source		1. Grid E	lectricity	2. S	olar 3.	Generator	4. Ba	ttery		
				5. Keros	ene		6.	6. Others (Specify):				
3	Monthly (	Cost for Electric	ity									
b.	Access	to Sanitation	n Facil	itv								
-	ilet Facility	100	Acres de la companya del companya de la companya del companya de la companya de l	Valida Santa Santa Santa Santa	ealed) 3. N	lon-San	itary					
	223.0	2.	Sanitar	y (Non-Wa	ater sealed	) 4. Ope	n					
c.	Cookin	g Facility										
1	Fuel for cooking			1. Supply (	Gas 2.	LPG	3. Firewood	d 4. Kerd	sene	5. Biogas		
			(	6. Dried Cow dung with straw, leaf's				7. Others (Specify):				
2	Monthly purchase	cost for	fuel					<u> </u>				
d.	Access	to Water		*9000								
1	From where and househ	you get safe old water?	drinkin	2. Tub	water e well ep tube wel	5.	4. River/Car Rain Pond/Ring		thers (sp	ecify)		
2		ater source (sp e well/Deep to			ned		2. Shar	red				
e.	Access	to Market se	rvices									
_	Access arket Facility		1000.1000.1000	aily needs			2. For b	uying and se	lling pro	ducts		
e. Ma	STANCOUR STAN		1. For d	aily needs	y village/to	wn 1.	2. For be		2. Ne	ducts earby e/town		
Ma	Location	1. Same	1. For d	aily needs			0000637 NB00157P0		2. Ne village	earby		
Ma i.	Location  Distance	1. Same village/tov	1. For de wn 1 km	aily needs 2. Nearb	y village/to		Same villaç	ge/town	2. Ne village	earby e/town		
i.	Location  Distance	1. Same village/tov Below 1 km	1. For de wn 1 km	aily needs 2. Nearb	y village/to Above 3 I	im B	Same villaç	ge/town 1 km – 3	2. Ne village	earby e/town pove 3 km		
Ma i. iii.	Location Distance  Access	1. Same village/tov Below 1 km  to Education i. Pr	1. For desired	aily needs 2. Nearb	y village/to Above 3 k	im B	Same village elow 1 km h School Above	ge/town 1 km – 3	2. Ne village km Al	earby e/town bove 3 km		
III.  III.  Ed	Location Distance Access Jucation	1. Same village/tov Below 1 km  to Education i. Pr	1. For dewn 1 km	2. Nearb  2. Nearb  3 km  Above 3 km	y village/to Above 3 h  ii. Secon Below	dary/Hig	Same village elow 1 km h School Above	1 km – 3	2. Ne village km Al	earby E/town pove 3 km		
i. iii.	Location Distance Access Jucation	1. Same village/tov Below 1 km  to Education i. Pr Below 1 1 1 km  to Healthcar	1. For delegant of the second	2. Nearb  2. Nearb  3 km  Above 3 km	ii. Secon Below 1 km	dary/Hig	Same village elow 1 km  gh School  Above 3 km	1 km – 3	2. Ne village km Al iii. Colleg 1 km – 3 km	earby e/town bove 3 kr		

h. TRAFFIC					
Availability of road network	1) Yes		2) No		
If yes, types of road condition?	1) Earthen	2) Pavement		3) Others	
What is the commonly available project area?	vehicle in the				

#### D. HOUSEHOLD INCOME

Source of Income	Average (BDT)	Monthly	Income
Service / Wage			
Agricultural income			
Livestock			
Fish Culturing			
Fish Capturing			
Business			
Pension (Widow/ Soldier/service etc.)			
Rent from Land			
Rent from Property			
Remittance from Family Member			
Small Businesses (shop)			
Small Scale Enterprises (manufacturing and processing)			
Any other (Specify):			
Total			

#### E. HOUSEHOLD EXPENDITURE

Expenditure items	Expenditure Mon (BDT)	thly Annual/ One time
Food and consumables		
Education		
Firewood/Cooking Fuel		
Diesel/petrol/ Transport		
Telephone/mobile phone		
Entertainment (movies, music, sightseeing, etc.)		
Healthcare/ Medical Expenditure		
Clothing		
Electricity		
Input cost (agriculture, fishing)		

Expenditure items	Expenditure (BDT)	Vionthly	Annual/ One time
Input cost (business and manufacturing)			
Rent paid for Agricultural Land Used			
Festival and other religious cultural event			
Loan repayment			
Payment to employees (if any)			
Other (specify)			
Total			

#### APPLICABLE FOR LANDOWNERS Please specify land use of land 2-Agricultural Land 1-Fellow Land 3-Waterbody Residential parcel leased to the proposed project? 5-Commercial 6-Plantation/ 8-Others orchard (Specify): Religious Institution If agricultural land, what is the 1.1.1 1-Single 2-Double 3-Multi cropping pattern? How many months and which months in a year do you perform agricultural activities? 1.1.2 Number of Months Name of Months What are the main crops 1.1.3 produced in the land? For Fishing purpose, usually which season do you perform the activity? 1.2.1 What type of fishes are mostly available in the project area? 1.2.2 What types of tools do you use 1.2.3 for fishing practices Is there any person who is fully dependent on fish culturing activities in the specific project 1.2.4 1-Yes 2-No area? If yes, information about that person (Name, Father's Name, 125 Phone Number, Address,) Do you have any other land 2. 1-Yes 2-No remaining after giving lease for the project? If yes, Amount (Decimal/Satak) of land and usage of land 2.1 Amount Usage What is the land size that has 3. been leased for the proposed project from you? (Decimal/ Satak) 4. Income from the land parcel

	(if the land owner is unable to say, ask for the total plot size and the land area taken for proposed propject. Take out the %. Ask for total income						
	from the plot and apply the above %. This will give the income from the land taken for proposed project)						
5.	Type of ownership of the land?	1-By Inherited	2-By	100	-Grant/		4-Others
5.1	If purchased, when did you buy the land?	<i>J</i>	Purcha (MM/YY		Donation		
5.2	How much money did you spent to buy the land?						
5.3	If by inherited/ donated, how many years do you/ your family possessing the land?						
6.	is the proposed project land parcel given on lease/Sharecropper?	1-Yes		2-No			
6.1	Number of leaseholders/ Agri labors/ sharecroppers/ fish farmers						
	ation about the leaseholders/ Ag		ppers/fi	sh fari	ners		
SI No	Name	Father's Name	Mobi	le Nun	nber		Address
L							
II.							
III.							
IV.							
V.							
VI.							
VII.							
VIII.							
IX.					Si		
6.2	Nature of agreement (if sharecropper, agriculture labor/ fish farmers)	1 - Written	2 Ve	erbal	3 – 0	her (S	Specify
7.	How many Timbers, Fruit bearing and Bamboo trees you have on the that land before procurement?	Timber:	Fruit	Bearing	g:	Bar	nboo:
8.	Any assets were present within the leased land? (Specify the name and no.)						
G.	AFFECTED PERSON						
1.	What type of loss did you face dur the land lease of proposed project			Acce	955	3.	Others (Pleas Specify)
				Road	d		

1.2.2	destination?  If not, do the proposed project construct any other way?		
1.2.1	alternative access road to go to your	1-Yes	2-No
1.1.4	What is your present annual income?		
1.1.3	What was your yearly income from the land?		
1.1.2	In What is your present occupational status?		

1.	Have you received payment for lease agreement?	1-Yes	2- No				
2.	For which purposes?		- 1				
3.	Payment received?	1-Full	2-Partially	<ol><li>Others (Specify):</li></ol>			
4.	What is the amount of Payment received?	Taka					
5.	Mode of payment	1-Direct Cash	2-Bank	Transfer			
6.	When was the payment received?		(MM/YYYY)				
7.	In which purposes you spent the payment?						
8.	If not paid or partially paid, reason for the same?	a) Payment A household	mount determined but	refused by			
		b) Payment A	mount not determined				
		c) Yet to rece	eive the Payment				
		d) The lease holder will receive the crop compensation and not him					
		e) Other (desc	cribe)				
9.	Did the leaseholder/sharecropper/ fish farmer receive crop compensation?	1-Yes	2- No				
10.	If no, how are you going to compensate their bsses?						
11.	What is the amount of compensation received as leaseholder/sharecropper?		Taka				
12.	Have you received any compensation of the tree		Taka				
13.	Is the compensation paid for the damages as the scheduled rates? (Crop schedule from Agri. Dept./ tree schedule as per size from Forest Dept./ structure from PWD)	1-Yes	2- No				
14.	How did you come to know that the proposed project will be constructed on your land?	2-Was inform project 3-UP Chairpe 4-Respective 5-Was inform	Ward Member ned by other village joing on my land				
15.	Did anyone from proposed project consult you before?	1-Yes	2- No				

If yes, who consulted how many days before start of construction work for proposed project?		1-Project Authorities 2-Contractors 3-UP Ward Members 4-UP Chairman 5-Upazila Officials 6-From DC Office 7-Any other Specify:				
			days before start of work			
17.	Will you receive any further payment for the construction of proposed project?	1-Yes	2-No			
18.	Preference for any other livelihood restoration initiatives					

#### I. GRIEVANCE REDRESSAL MECHANISM DURING LAND PURCHASE

1	Do you know about the project's Grievance Redressal Mechanism?	1-Yes	2-No
2	Do you have contact details of the members of the GRC?	1-Yes	2-No
3	Any complaint/grievance issues, you have/had? (Regarding payment, disturbances due to project activities, transfer of land, livelihood compensation, any Other)	1-Yes	2-No
4	Was that resolved to your satisfaction?	1-Yes	2-No
5	Any other grievance/suggestions you want to inform us?		

3) No

# J. PROPOSED PROJECT RELATED INFORMATION Do you have any information regarding the proposed project? 1) Yes, | know about project

ut the	2) Yes, somewhat						
	4) No response						

If yes, from where did you hear about the project?

What about your perception regarding this proposed project?	1) Positive	
If positive, what is your expectation from the project?		

2)	Negative

If negative, what type of negative impact will be there?

	Problem		Extent							
			High		Moderate		Low		No Problem	
1.	GBV/SEAH									
2.	Social Security									
3.	Unemployment									
4.	Gender Inequality:		<u> </u>							
5.	Air Pollution									
6.	Sound Pollution									
7.	Water pollution				1				-	
8.	Water logging									
	55 5		ķ.							
	GENDER ANALYSI		allanna d ta	ta == -= 1					****	
	omen of the household / unity/ village alone for m						1-Yes		2-No	)
	omen of the household in	nvolved i	n financial	decisio	ons of the		1-Yes		2-No	)
house								0.5		
	s the owner of Househol						1. Male 2. F			3. Both
	s the decision maker of y					_	1. Male	2. Fen	0.000	3. Both
	s the prime earning mem as the stake of financial	-					Male     Male	2. Fen		3. Both
۸.	NEED ASSESSMEN	IT.								
			PORTUN	ITIES	FOR EM	PLOY	MENT IN	OUR I	oc	ALITY
ı	NEED ASSESSMEN AVAILABLE SOUR				FOR EMP	PLOYM		OUR L		ALITY
1)	AVAILABLE SOUR		2) Moto	or med		PLOYM	3) L			ALITY
1)	AVAILABLE SOUR		2) Moto 5) Rick	or med	hanics van pulling	PLOYM	3) L 6) F	vestock	e e	
1) 4) 7)	AVAILABLE SOUR Agriculture Auto Rickshaw Pulling		2) Moto 5) Rick	or med shaw /	hanics ivan pulling ness	PLOYM	3) L 6) F 9) P	ivestock isheries	e e	
4)	AVAILABLE SOUR Agriculture Auto Rickshaw Pulling Horticulture	CES/OF	<ol> <li>Moto</li> <li>Rick</li> <li>Sma</li> <li>Tran</li> </ol>	or med shaw / Il busi sport \	hanics Ivan pulling ness Working		3) L 6) F 9) P	ivestock isheries oultry re	e e	
1) 4) 7) 10) Does memb	AVAILABLE SOUR Agriculture Auto Rickshaw Pulling Horticulture CNG Auto Driving	CES/OF	Moto     Rick     Sma     Tran     RSKILL	or med shaw / Il busi sport \	hanics Ivan pulling ness Working		3) L 6) F 9) P	ivestock isheries oultry re	e e	
1) 4) 7) 10) b. Does memb skill de	AVAILABLE SOUR Agriculture Auto Rickshaw Pulling Hortlculture CNG Auto Driving PREFERRED TRAII anyone of your HH er need any training for	NING F	Moto     Rick     Sma     Tran     RSKILL	or med shaw / Il busi sport \	hanics Ivan pulling ness Working	IT	3) L 6) F 9) P 12) O	ivestock isheries oultry re	aring	
1) 4) 7) 10) Does memb skill de	AVAILABLE SOUR Agriculture Auto Rickshaw Pulling Horticulture CNG Auto Driving PREFERRED TRAIL anyone of your HH er need any training for evelopment?	NING F	2) Moto 5) Rick 8) Sma 11) Tran OR SKILL	shaw / Ill busin sport \	hanics Ivan pulling ness Working ELOPMEN	IT 2.	3) L 6) F 9) P 12) C	ivestock isheries oultry re thers	aring	
1) 4) 7) 10) Does memb skill de	AVAILABLE SOUR Agriculture Auto Rickshaw Pulling Horticulture CNG Auto Driving PREFERRED TRAII anyone of your HH er need any training for evelopment?  please specify the	1) Cc 5) Mi	2) Moto 5) Rick 8) Sma 11) Tran DR SKILL es	shaw / shaw / Ill busin sport \ DEV	hanics fivan pulling ness Working ELOPMEN	3) 7)	3) L 6) F 9) P 12) O	isheries oultry re thers 4) 8)	aring	chanical